

## The Ludham Community Archive Group

The group came together during the Jubilee year of 2002 to celebrate it through a community event in the village. The result was a textile triptych, which was completed with the collaboration of over 100 residents of the village. It is now on show in the Parish Church of St. Catherine's. We were supported in this enterprise by the Arts Officer of North Norfolk District Council, Brenda Seymore, and by our Art Tutor, Nicky Maule.

While the project was in progress we introduced local walks, led by knowledgeable villagers, to learn more about the community in which we live. Winter walks also evolved from this. We were also introduced to a method of recording the information that we were acquiring during this process and it was at this point that the archive aspect of the project really began.

Ludham Archive is held on computer and continues to expand as further information comes to light. Photographic, pictorial and a variety of other images, supplemented by reminiscences form the basis of the archive. In addition, many people have been interviewed and the results recorded. All of this is seen as a beginning of what should become a continuing process to record the evolution of a changing community. Archive materials are open to access by villagers and can be seen at regular evening meetings. Dates of meetings can be found in the monthly parish newsletter.

The archive provides the source of material to make publications available as CD Rom and other visual media, as well as pamphlets and booklets.

## LUDHAM THEN AND NOW - Compiled By Kathie Jones

The Broadland village of Ludham looks timeless, but change is all around us. This booklet contains a collection of "Then and Now" pictures specially created for the Ludham Archive Open Day 2010. The 'old' photographs have been taken from the Archive collection and we then took new pictures duplicating the position and angles to reproduce the modern equivalents in 2010.

As you might expect, some things have changed very little, some no longer exist at all and some have altered almost beyond recognition. One of the interesting things that became obvious was that there was not much traffic back then and we now often have to risk life and limb, to stand in the same place – in the middle of a main road! Those who contributed to the 'now' photographs are:-





THEN

Norwich Road from Stocks Hill



THEN

Oulton Cottage & Lancaster House

NOW



THEN, The Old Vicarage



NOW, Nursing Home, Norwich Road



THEN

Alma Cottages, Norwich Road

NOW



THEN

Brickworks, Womack

NOW





THEN

The Malthouse, Womack






and NOW



THEN

Albury House on Catfield Road





The Street, THEN

and NOW



THEN, Rear of Albury House, 1950's

NOW, Malthouse Bend



THEN, A. J. Gower (the butcher)



NOW, Thrower's car park



The Methodist Chapel, Hight St. in 1867 THEN

and NOW





Manor Whin



The Grange

NOW



THEN Corner Cabin as a shop

and NOW as a residence



THEN, Myholme, Catfield Road



NOW, Et Tare



THEN

Rice Cottages

NOW



THEN, Brooks's Garage on Catfield Road





THEN, Ludham Church (front view)



THEN, Lych Gate (front view)

NOW



THEN, Ludham Church (rear view)

NOW



THEN, Lych Gate (rear view)

NOW



THEN, Ludham Church (interior)

NOW



Bob's Cottage, Stocks Hill THEN

and NOW

## HOW HILL HOUSE



THEN

NOW





THEN

The Entrance

NOW



THEN

NOW





THEN

The Interior



THEN

Norwich Road from the Church Tower





THEN

The Garage (Clarke's) on The Street

NOW





THEN

House and Garage Forecourt

NOW







THEN

Norwich Road





THEN, Toad Hole Cottage

and NOW, a museum



THEN

Broadmead Farm

NOW



THEN, Parkinson's Shop



NOW, Ludham Bridge Shop



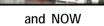
THEN, Roll's Garage



NOW, Three Houses



Beaumont's Mill THEN





THEN, Johnson St. Chapel



NOW, a residence



THEN, Womack View in Staithe Road

NOW, The White House





THEN, H. D. Brooks

NOW, The Cat's Whiskers



THEN, Knacky Knight's Shop



NOW, Alfresco Tearoom



THEN, Three cottages



NOW, Hall Common Cottage





The Dog Inn, THEN and NOW





THEN

Front view of The Old Post Office

NOW



THEN

Side view of The Old Post Office

NOW

10000





NOW, Baker's Arms Green



THEN




NOW



THEN

The Great Barn at Ludham Hall

NOW



THEN

Ludham Bridge

NOW





THEN

Johnson Street





THEN

Stock's Hill







THEN

Folley House, Catfield Road

NOW





THEN

The rear of Rose Cottage

NOW





THEN

Thrower's Shop



THEN

West Terrace

NOW



THEN, Malthouse Barn



NOW, Malthouse Farmhouse





THEN

Cook's Corner

NOW



THEN

Manor Farm, Staithe Road





THEN

The Surgery



THEN

Norwich Road

NOW



THEN







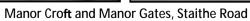
THEN

The King's Arms

NOW



THEN



NOW



THEN, Planet Codwood, fish and chip shop NOW, King's Arms car park and smoking area We are grateful to everyone who has supported us in this project, particularly our local sponsors who are listed below.

## **Sponsors**

- Neil Smalley Landscape Painter in Oils
- A. J. Gower & Son (Rodney Wright)
- Throwers of Ludham
- Ludham Marine (John Brinded)
- "Ryder Marine UK" Bosuns Locker Chandlery
- Emily Rose Wild Life Trips
- The Bridge Stores
- Wayfarers Restaurant
- Environair Stsyems
- Ludham Garages Ltd.
- East Coat Leisure Ltd. High House Farm, Ludham
- Swallowtail Boatyard, Colin and Wendy Buttifant & Son
- Flowers By Kim
- Womack Staithe Trust

Then and Now Booklet Issue 2. April 2007 Written by Kathie Jones Re-Edited by Jon Simpson, 2015.



